

FINAL REPORT

AIC 20 - 1002

MISSION AVIATION FELLOWSHIP

P2-MAI

Cessna 208 Caravan

Loss of control during landing at Miyanmin Airstrip

Papua New Guinea

14th February 2020

ABOUT THE AIC

The Accident Investigation Commission (AIC) is an independent statutory agency within Papua New Guinea (PNG). The AIC is governed by a Commission and is entirely separate from the judiciary, transport regulators, policy makers and service providers. The AIC's function is to improve safety and public confidence in the aviation mode of transport through excellence in: independent investigation of aviation accidents and other safety occurrences within the aviation system; safety data recording and analysis; and fostering safety awareness, knowledge and action.

The AIC is responsible for investigating accidents and other transport safety matters involving civil aviation in PNG, as well as participating in overseas investigations involving PNG registered aircraft. A primary concern is the safety of commercial transport, with particular regard to fare-paying passenger operations.

The AIC performs its functions in accordance with the provisions of the *PNG Civil Aviation Act* 2000 (As amended), and the Commissions of Inquiry Act 1951, and in accordance with Annex 13 to the Convention on International Civil Aviation.

The objective of a safety investigation is to identify and reduce safety-related risk. AIC investigations determine and communicate the safety factors related to the transport safety matter being investigated.

It is not a function of the AIC to apportion blame or determine liability. At the same time, an investigation report must include relevant factual material of sufficient weight to support the analysis and findings. At all times the AIC endeavours to balance the use of material that could imply adverse comment with the need to properly explain what happened, and why it happened, in a fair and unbiased manner.

ABOUT THE REPORT

At 17:05 local time (07:05 UTC), on 14 February 2020, Mission Aviation Fellowship notified the Papua New Guinea Accident Investigation Commission (AIC) by telephone of the accident involving a Cessna 208 Caravan aircraft, registered P2-MAI, owned and operated by Mission Aviation Fellowship PNG Limited. The AIC immediately commenced an investigation.

This *Final Report* was produced by the PNG AIC, PO Box 1709, Boroko 111, NCD, Papua New Guinea and the Commission has made it publicly available in accordance with ICAO Annex 13, Chapter 3, paragraph 6.5. It will be published on the PNG AIC website.

The report is based on the investigation carried out by the AIC under the Papua New Guinea *Civil Aviation Act 2000 (As Amended)*, and *Annex 13 to the Convention on International Civil Aviation*. It contains factual information, analysis of that information, findings and contributing (causal) factors, other factors, safety actions, and safety recommendations.

Although AIC investigations explore the areas surrounding an occurrence, only those facts that are relevant to understanding how and why the accident occurred are included in the report. The report may also contain other non-contributing factors which have been identified as safety deficiencies for the purpose of improving safety.

Readers are advised that in accordance with *Annex 13 to the Convention on International Civil Aviation*, it is not the purpose of an AIC aircraft accident investigation to apportion blame or liability. The sole objective of the investigation and the final report is the prevention of accidents and incidents (Reference: *ICAO Annex 13, Chapter 3, paragraph 3.1*). Consequently, AIC reports are confined to matters of safety significance and may be misleading if used for any other purpose.

Hubert Namani, LLB Chief Commissioner 30 December 2020

TABLE OF CONTENTS

TABLE OF CONTENTS4					
1	FACTUAL INFORMATION11				
	1.1	History of	f the flight1	1	
	1.2	Injuries to	p persons	2	
	1.3	Damage t	o aircraft12	2	
	1.4	Other dan	nage14	4	
	1.5	Personnel information		4	
		1.5.1	Pilot Under Instruction (PUI)14	4	
		1.5.2	Instructor Pilot (IP)1	5	
	1.6	Aircraft I	nformation1	5	
		1.6.1	Aircraft data1	5	
		1.6.2	Engine data10	6	
		1.6.3	Propeller data10	б	
		1.6.4	Weight and Balance10	б	
		1.6.5	Fuel17	7	
		1.6.6	Aircraft serviceability and Airworthiness17	7	
	1.7 Meteorological information		ogical information1	7	
		1.7.1	Weather Forecast	7	
		1.7.2	Pilot Observed Weather1	7	
	1.8	Aids to navigation		8	
	1.9	Communications		8	
	1.10	Aerodrome information		8	
		1.10.1 Miyanmin Airstrip Survey Data		8	
	1.11	Flight recorders		9	
		1.11.1	Other Electronic Data Recording Device	9	
	1.12	2 Wreckage and impact information		0	
	1.13	3 Medical and pathological information		2	
	1.14	Fire		2	
	1.15	Survival A	Aspects22	2	
	1.16	Tests and	research	2	
	1.17	Organisat	ional and management information2.	3	
		1.17.1	Operator	3	
		1.17.2	Pilot Training and Checking Manual2	3	
		1.17.3	Standard Operating Procedures (SOP)22	3	
	1.17.4 Operational Hazard Identification and Reporting System				

	1.18	Additional information		
	1.19	Useful or	effective investigation	25
2	ANAI	LYSIS		
	2.1	General		26
	2.2	Flight ope	erations	26
	2.3	Organizat	ional	27
		2.3.1	Operational Hazard Identification and Reporting System	27
3	CON	CLUSION	S	28
	3.1	Findings.		28
		3.1.1	Aircraft	28
		3.1.2	Crew	28
		3.1.3	Flight operations	28
		3.1.4	Operator	28
		3.1.5	Rural Airstrip Agency (RAA)	28
		3.1.6	Flight recorders	29
		3.1.7	Medical	29
		3.1.8	Survivability	29
	3.2	Causes [C	Contributing factors]	29
	3.3	Other fac	tors	29
4	RECO	OMMEND	ATIONS	30
	4.1	Recomme	endations	30
		4.1.1	Recommendation number AIC 20-R28/20-1002 to MAF PNG Limited	
		4.1.2	Recommendation number AIC 20-R29/20-1002 to MAF PNG Limited	
5	Appe	ndices		31
	5.1	Appendix	A: FIS Flight Strip for the accident flight	31
	5.2	Appendix	B: RAA Miyanmin Survey Report	31
	5.3	Appendix	C: MAF PNG Miyanmin Airstrip Survey Report	33
	5.4	· ·	D: Cessna 208 AFM Performance Chart for Landin for Short Field with cargo pod installed	•
	5.5	MAF PN	G Internal NOTAM	36
	5.6		G Airstrip diagram for Miyanmin showing airstrip s	

FIGURES

Figure 1: P2-MAI flight and accident location	. 11
Figure 2:Damage to nose landing gear	. 13
Figure 3: Damage to propeller blades	. 13
Figure 4: Damage to right wing	. 14
Figure 5: G1000 recorded parameters data plot of the accident flight	. 20
Figure 6: Overview of landing roll track-Full length (Source MAF PNG)	. 21
Figure 7: Overview of landing roll track-Mid length (Source MAF PNG)	. 21
Figure 8: Tyre and impact markings on the runway	. 22

TABLES

Table	1:Injuries to	persons	12	2
-------	---------------	---------	----	---

GLOSSARY OF ABBREVIATION

AFM	:	Aircraft Flight Manual
AGL	:	Above ground level
AIC	:	Accident Investigation Commission
AMSL	:	Above mean sea level
AOC	:	Air operator certificate
MOC ATC	:	Maintenance Organisation certificate Air traffic control
ATS	•	Air traffic services
CAR	•	Civil Aviation Rule
C	•	Degree Celsius (Centigrade)
CASA PNG	•	Civil Aviation Safety Authority Papua New Guinea
CG	•	Centre of gravity
cm		Centimeter (s)
C of A	:	Certificate of Airworthiness
CPL	:	Commercial pilot licence
CRM	:	Crew resource management
C208	:	Cessna 208
CTM	:	Crew Training Manager
DFR	:	Daily Flight Record
ft	:	Foot (feet)
FOM	:	Flight Operations Manager
GPS	:	Global positioning system
h	:	Hour (s)
HF	:	High Frequency (3,000 to 30,000 kHz)
ICUS	:	In command under supervision
IIC	:	Investigator-in-Charge
IP	:	Instructor Pilot
kg	:	Kilogram(s)
kt	:	Knot (s)
L	:	Litre (s)
lb	:	Pound(s)
lb-ft	:	Pounds force foot
LDG	:	Landing
LOFT	:	Line-oriented flight training
LPS	:	Line Pilot Standardisation
m	:	Metre (s)
max	:	maximum
MAF PNG	:	Mission Aviation Fellowship Papua New Guinea
MAF-I	:	Mission Aviation Fellowship International
min	:	Minutes(s)
MLW	:	Maximum Landing Weight
MOC	:	Maintenance organization certificate
MTOW	:	Maximum take-off weight
NM	:	Nautical mile(s)

ICAO	:	International Civil Aviation Organization
IP	:	Instructor Pilot
No.	:	Number
NLG	:	Nose Landing Gear
OLS	:	Obstacle Limitation Surfaces
SOP	:	Standard Operating Procedure
PUI	:	Pilot Under Instruction
RAA	:	Rural Airstrip Agency
SAR	:	Search and Rescue
SOPs	:	Standard Operating Procedures
UTC	:	Coordinated Universal Time

INTRODUCTION

SYNOPSIS

On 14 February 2020, at 14:45 local time (04:45 UTC), a Cessna 208 Caravan aircraft, registered P2-MAI, owned and operated by Mission Aviation Fellowship (MAF) PNG Limited, experienced a landing roll accident after losing directional control of the aircraft at Miyanmin Airstrip, while conducting a non-scheduled passenger flight from Telefomin, Sandaun Province.

The aircraft departed Telefomin Airstrip for Miyanmin Airstrip with 11 persons on board: 2 pilots and 9 passengers.

According to evidence gathered, the aircraft touched down 36 m past the strip 11 (110°) threshold and initially rolled for about 175 m close to the centerline. It then veered left, over the next 70 metres, about 2 metres from the centerline. At this point, the aircraft lined up parallel to the centerline and travelled a further 70 m up strip. During this time, the aircraft's left main wheel entered very soft ground 10 m in from the left edge of the strip, and intermittently bogged the strip surface to a depth of 10 cm. The aircraft further veered left again, and continued to travel for about 42 m until the nose wheel also entered very soft ground 10 m from the left edge of the strip. At this point, the nose wheel together with the left main wheel (intermittently) bogged the strip surface to a depth of 30 cm as the aircraft travelled for at least 21 m before it did a final sharp left turn, causing the aircraft to tip onto its starboard side. The propeller blades struck the ground followed by the wingtip impacting the ground. The aircraft tipped forward and came to rest on the nosewheel.

During interview, the crew stated that a loud bang was heard, approximately 1-2 seconds before the aircraft came to a stop.

All the passengers and crew evacuated the aircraft without injuries.

1 FACTUAL INFORMATION

1.1 History of the flight

On 14 February 2020, at 14:45 local time (04:45 UTC¹), a Cessna 208 Caravan single engine aircraft, registered P2-MAI, owned and operated by Mission Aviation Fellowship (MAF) PNG Limited, experienced a landing roll accident after directional control of the aircraft was lost at Miyanmin Airstrip, while conducting a non-scheduled passenger commercial air transport flight from Telefomin, Sandaun Province.



Figure 1: P2-MAI flight and accident location

The pilot flying was occupying the left seat and was Pilot Under Instruction (PUI). The Instructor Pilot (IP) was occupying the right seat and was supervising the PUI.

The recorded Global Positioning System (GPS)² data showed that the aircraft entered the Miyanmin area at around 14:40. The aircraft tracked towards the airstrip at about 1,200 ft Above ground level (AGL)³ and crossed overhead for an inspection of the surface and wind conditions.

The flight crew stated that the area was clear of cloud when they arrived. They reported that when they arrived overhead, they did not observe signs of standing water or obstacles on the strip surface, the grass appeared cut, and the windsock showed that the wind at the surface was calm.

^{1.} The 24-hour clock, in Coordinated Universal Time (UTC) is used in this report to describe the local time as specific events occurred. Local time in the area of the accident is UTC +10 hours.

^{2.} The recorded GPS data was taken from the Garmin G1000 data file for P2-MAI flight from Telefomin to Miyanmin, 14 February 2020. The G1000 is an integrated flight instrument system typically composed of two display units, one serving as a primary flight display, and one as a multi-function display. Manufactured by Garmin, it serves as a replacement for most conventional flight instruments and avionics.

^{3.} Above ground level (AGL). All heights hereon are on AGL and are referenced to the Miyanmin Airstrip threshold elevation of 2,500 ft taken from the Airstrip Guide, 2012.

According to the recorded GPS data, the aircraft entered the Miyanmin area at around 14:40. and crossed overhead for an inspection of the surface and wind conditions then joined downwind, descending from 1,200 ft above ground level (AGL) to 1,000 ft AGL before turning onto base. The aircraft began descending as it turned to line up on the final approach profile. The data showed that there was a tailwind component of 5-15 kt on base turn. The aircraft overshot the turn onto final approach, 1.6 nm from the touchdown point at 900 ft. The aircraft subsequently turned left and tracked to establish on the centerline. The aircraft lined up on the centerline about 1.3 nm from the touchdown point, at a height of about 500 ft and continued the approach and landed at 14:45 with an airspeed of 73 kt (77 kt ground speed).

According to evidence gathered, the aircraft touched down 36 m beyond the strip 11 threshold and initially rolled for about 175 m close to the centerline. It then veered left, over the next 70 metres, about 2 metres from the centreline. At this point, the aircraft lined up parallel to the centerline and travelled a further 70 m up strip. During this time, the aircraft's left main wheel entered into a very soft ground area, 10 m in from the left edge of the strip, and intermittently bogged the strip surface to a depth of 10 cm. The aircraft further veered left again, and continued to travel for about 42 m until the nose wheel also entered very soft ground 10 m from the left edge of the strip. At this point, the nose wheel together with the left main wheel (intermittently) bogged the strip surface to a depth of 30 cm as the aircraft travelled for at least 21 m before it did a final sharp left turn causing the aircraft to tip onto its right side. The propeller blades struck the ground followed by the wingtip impacting the ground. The aircraft tipped forward and came to rest on the nosewheel.

During interview, the crew stated that a loud bang was heard, approximately 1-2 seconds before the aircraft came to a stop

All the passengers and crew evacuated the aircraft without injuries.

Injuries	Flight crew	Passengers	Total in Aircraft	Others
Fatal	-	-	-	-
Serious	-	-	-	-
Minor	-	-	-	Not applicable
Nil Injuries	2	9	11	Not applicable
TOTAL	2	9	11	-

1.2 Injuries to persons

Table 1:Injuries to persons

1.3 Damage to aircraft

The aircraft sustained substantial damage to the nose landing gear (NLG), propeller blades and the outboard section of the right wing.




Figure 2:Damage to nose landing gear



Figure 3: Damage to propeller blades



Figure 4: Damage to right wing

1.4 Other damage

No damage to property or the environment was observed or reported.

1.5 Personnel information

1.5.1 Pilot Under Instruction (PUI)

Age	: 38 years
Gender	: Male
Nationality	: British
Type of license	: CPL (Aeroplane)
Type rating	: Single Engine Aeroplane (Land)
	<5700Kg MTOW, C208
Total flying time	: 3,208.67 h
Total hours on type (C208)	: 30.83 h
Total in command	: 2,978.92 h
Total last 90 days	: 11.42 h
Total on type last 90 days	: 11.42 h
Total last 7 days	: 7 h
Total on type last 7 days	: 7 h
Total hours last 24 hours	: 3.1 h
Medical Class	: One
Valid to	: 28/07/2020
Medical Limitation	: Corrective lenses worn

The PUI's training records reviewed by the AIC indicated that he had received the standard company training for the aircraft type. This included ground, simulator and flight training. The pilot also completed his Base Training and Base Check. The PUI had also completed his licence conversion and type rating check flight.

At the time of the accident, the PUI was undergoing Line-Oriented Flight Training (LOFT).

1.5.2 Instructor Pilot (IP)

: 60 years
: Male
: British
: CPL (Aeroplane)
: Single Engine Aeroplane (Land)
<5700Kg MTOW, Multi Engine Aeroplane (Land) - DHC6
: 7,367.1 h
: 1,722.2 h
: 5,766.7 h
: 98.7 h
: 98.7 h
: 19 h
: 19 h
: 7 h
: 7 h
: 662 h
: One
: 28/07/2020
: Distance Reading Correction

The IP had an Instrument of Authorisation (IOA) to carry out functions of a flight instructor in accordance with PNG Civil Aviation Rule (CAR) Part 61.305 (d) 'Category D Flight Instructor'. The IOA authorises the IP to conduct the following:

- Line Training-Captains
- Line Training-Training Captains
- Base Training-Training Captains

1.6 Aircraft Information

1.6.1 Aircraft data

Aircraft manufacturer	: Textron Aviation Inc
Model	: Cessna 208 Caravan
Serial number	: 20800613
Date of manufacture	: 24 August 2018
Number of Engines	: 1
Nationality	: Papua New Guinea
Registration	: P2-MAI
Name of the owner	: Mission Aviation Fellowship PNG Limited
Name of the operator	: Mission Aviation Fellowship PNG Limited

Certificate of Airworthiness Number	: 412
Certificate of Airworthiness issued	: 6 February 2019
Period of Validity	: Non-Terminating
Certificate of Registration Number	: 412
Certificate of Registration issued	: 14 January 2019
Period of Validity	: Perpetual
Total Airframe hours	: 566.4 h
Total Airframe cycles	: 1,069

1.6.2 Engine data

Engine type	: Turbo-propeller
Manufacturer	: Pratt and Whitney Canada
Model	: PT6A-114A
Serial number	: PCE-PC2271
Total Engine Hours	: 566.4 h

1.6.3 Propeller data

Manufacturer	: McCauley
Model	: 3GFR34C703-B
Serial number	: 951897
Total Propeller hours since overhaul	: 816.6 h

1.6.4 Weight and Balance

The weight and center of gravity of the aircraft for the flight was considered during the investigation.

P2-MAI has the *AeroAcoustics APE STOL*⁴ payload extender modification. The Operator's SOP Manual, Section 6.1 (c) states that their C208 aircraft which have this modification have a maximum takeoff weight and landing weight of 3,793 kg.

The Daily Flight Record (DFR) showed that the aircraft departed from Telefomin with a take-off weight of 3,684 kg. The aircraft landed at Miyanmin Airstrip with a landing weight of 3,651 kg.

The investigation determined that the aircraft was within its weight and centre of gravity limits.

⁴ AeroAcoustics APE STOL greatly enhances the payload capability and operational flexibility of the Caravan. The improved performance results in the significant advantage of the APE STOL for Caravan operations.

1.6.5 Fuel

According to the Daily Flight Record (DFR), the fuel that was onboard the aircraft after the accident was 571 L.

The pilot indicated that there were no engine abnormalities during the flight. This indicated that fuel was not a contributing factor to this accident.

1.6.6 Aircraft serviceability and Airworthiness

A review of the maintenance documentation of the aircraft provided by MAF to the AIC in the context of the investigation did not identify airworthiness related issues that could have caused or contributed to the occurrence.

The last maintenance record showed that the aircraft was serviceable for the flight on the day of the accident.

1.7 Meteorological information

1.7.1 Weather Forecast

The Area Forecast for the Tabubil area, in which Miyanmin Airstrip is located, was provided to the investigation by PNG National Weather Service. The forecast was valid from 09:00 to 21:00 on 14 February 2020 as follows:

Wind	: 7,000 ft, 90°/10 kt 10,000 ft, 80°/10 kt
Visibility	: 500 m with fog, 3,000 m with thunderstorms and rain and 4,000 m with showers and rain and/or rain and drizzles (four-hourly interval from 09:00 to 21:00 on 14 February 2020).
Cloud	 : 1,800 ft to 45,000 ft - Isolated cumulonimbus⁵ clouds 500 ft to 3,000 ft - Broken stratus⁶ clouds with intermittent precipitation
	 1,500 ft to 10,000 ft 3,000 ft to 8,000 ft Scattered cumulous⁷ clouds with broken showers Scattered stratocumulus⁸ clouds at base with broken rain and drizzle
	10,000 ft to 18,000 ft - Scattered altocumulus ⁹ clouds at base

1.7.2 Pilot Observed Weather

The crew indicated that when they arrived in the Miyanmin area, they observed that the area was clear of clouds and the wind was calm.

⁵ Cumulonimbus is a dense, towering vertical cloud, forming from water vapor carried by powerful upward air currents. If observed during a storm, these clouds may be referred to as thunderheads. Cumulonimbus can form alone, in clusters, or along cold front squall lines.

⁶ Stratus clouds are low-level clouds characterized by horizontal layering with a uniform base, as opposed to convective or cumuliform clouds that are formed by rising thermals. More specifically, the term *stratus* is used to describe flat, hazy, featureless clouds at low altitudes varying in colour from dark gray to nearly white.

⁷Cumulus clouds are puffy clouds that sometimes look like pieces of floating cotton. The base of each cloud is often flat and may be only 1000 meters (3300 feet) above the ground. The top of the cloud has rounded towers.

⁸ Stratocumulus clouds are low-level clumps or patches of cloud varying in colour from bright white to dark grey. They are the most common clouds on earth recognised by their well-defined bases, with some parts often darker than others. They usually have gaps between them, but they can also be joined together.
⁹ Altocumulus is a middle-altitude cloud genus that belongs mainly to the stratocumuli form physical category characterized by globular masses or rolls in layers or patches, the individual elements being larger and darker than those of cirrocumulus and smaller than those of stratocumulus.

1.8 Aids to navigation

Ground-based navigation aids, onboard navigation aids, aerodrome visual ground aids and their serviceability were not a factor in this occurrence.

1.9 Communications

All communications between the crew of P2-MAI and Madang Flight Service was on High Frequency (HF).

The recorded flight progress strip data (See Appendix A) revealed that the pilot reported over Miyanmin circuit area at 14:41, and made a ground call at 14:56.

1.10 Aerodrome Information

Miyanmin Airstrip is located in the Sandaun Province. It is a one-way landing strip with 11 (110°) landing direction and 29 (290°) take-off direction.

On 10 June 2020, the Miyanmin Airstrip was jointly surveyed by the Rural Airstrip Agency (RAA) and MAF PNG Limited.

Airstrip name	: Miyanmin Airstrip
ICAO Code	: AYIY
IATA Code	: MPX
District and Province	: Telefomin, Sandaun Province
Airstrip type	: One-way
Latitude	: 4°54'11.00"S
Longitude	: 141°37'15.00"E
Strip Elevation (amsl)	: 2,500 ft
Strip length	: 642 m
Strip Width	: 25 m
Average Overall Slope	: 7.8 %
Surface cover	: Short grass
Surface hardness	: Medium
Soil type	: Fine-grain soil (silt, clay)
Soil moisture	: Wet
Surface roughness	: Smooth

1.10.1 Miyanmin Airstrip Survey Data

The last survey that was conducted for Miyanmin Airstrip was by MAF on 9 March 2011, which pre-dated the establishment of Rural Airstrip Agency (RAA).

On 10 June 2020, a new survey was conducted at Miyanmin Airstrip jointly by RAA and MAF PNG with reference to the *Advisory Circular* (AC) *139-6 Aerodrome design, Aeroplanes at or Below 5700 kg MCTOW* and MAF international standards. The results of the survey showed that the strip centerline was quite firm, but about 5 m outward from the centerline was very soft, down to a depth of about 20-30 cm.

The camber of transverse slope¹⁰ measured during the survey was against MAF International Standards, which should be limited to a maximum of 3% (1.7°) in order to minimise erosion.

¹⁰Camber is a geometric feature of pavement surfaces: the transverse slope with respect to the horizon. It provides a drainage gradient so that water will run off the surface to a drainage system such as a gutter or ditch.

A camber of transverse slope that is 3° or 4° from the centerline to the sides is classified by MAF as a risk. The camber of transverse slope in most areas surveyed was 0° to 2° of camber across the width of the strip.

The recent survey results show that the camber of transverse slope at Miyanmin Airstrip is 4° , which is 2.3° more than the recommended 1.7°. The survey also identified that the camber of 4° was within 5 m outward from the centerline and levels off to the drainage along the sides of the strip (*See Appendices 5.2 and 5.3*).

From the findings identified during the recent survey, a formal risk assessment was conducted by the Operator and the local community was advised to remove about 20-30 cm of the entire strip surface in order to get down to the firm sub-base (gravel underneath).

Miyanmin Airstrip remains closed for an indefinite period for MAF Operations (See Appendix 5.5 and 5.6).

1.11 Flight recorders

The aircraft was not equipped with a flight data recorder (FDR) or a cockpit voice recorder (CVR), neither were they required by PNG Civil Aviation Rules.

1.11.1 Other Electronic Data Recording Device

1.11.1.1 Garmin G1000

The aircraft was fitted with a Garmin G1000 integrated avionics system.

The G1000 is capable of recording the primary instrument display data and engine parameters at an interval of 1 second on a flight data log memory card.

The recorded data of the accident flight was downloaded from the memory by the Operator and provided to the AIC. Pertinent data from the recording was used to generate a graphical plot which consisted of the downwind, base, final and after touchdown (See Figure 5).

About 2 seconds after touch down, the torque parameter began to increase and subsequently developed a peak value of 591 lb-ft.

An increase in torque was an indication of the application of the reverse thrust. About the same time the torque was increasing, the heading began to fluctuate which was an indication of the aircraft commencing to lose directional control.

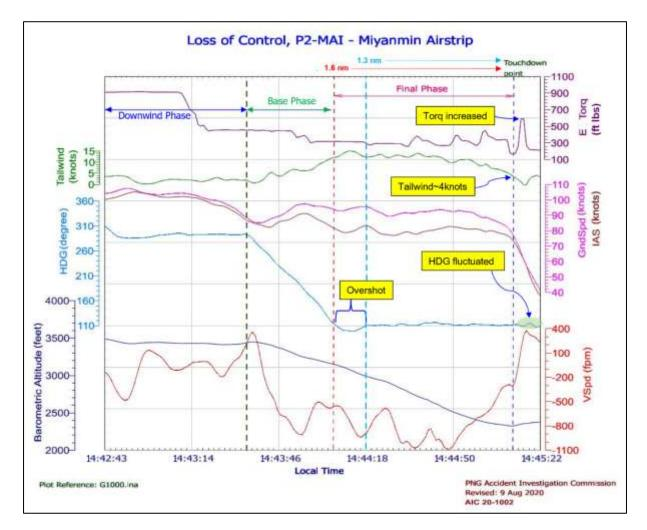


Figure 5: G1000 recorded parameters data plot of the accident flight.

1.12 Wreckage and impact information

The aircraft tyre markings diagrams (See Figures 6,7,8) were used to establish and describe the aircraft's landing roll at Miyanmin Airstrip.

The aircraft touched down 36 m beyond the threshold and initially rolled for about 175 m close to the centerline. The aircraft then veered 2 m left of the centerline, travelling a distance of 70 m up strip. At this point, the aircraft lined up parallel to the centerline and travelled a further 70 m up strip. During this time, the aircraft's left main wheel entered relatively soft surface and continued intermittently bogging to depths measured to be about 10 cm.

The tyre markings show that the aircraft veered left again, and continued rolling for about 42 m until the nose wheel also began entering the soft ground. At this point, the nose wheel also began burrowing the surface. The aircraft travelled another 21 m before entering a sharp left turn, causing it tip onto its right side.

The nose landing gear spring attachment bolts sheared off as the nose wheel bogged deep into the ground with momentum resulting in the drag link spring getting detached from the NLG (See Figure 2).

It was evident from the damage to the propeller blades that the propeller was being powered and that the blades were in the idle to beta range when they struck the surface, followed by the right wing impacting the ground.

All three propeller blades were bent towards the trailing edge of each blade (See Figure 3).

The damage on the propeller blades indicated that there was power at the time of impact.

The outboard section of the right wing impacted the ground and was bent upwards when the aircraft tipped to its starboard side (See Figure 4).



Figure 6: Overview of landing roll track-Full length (Source MAF PNG)

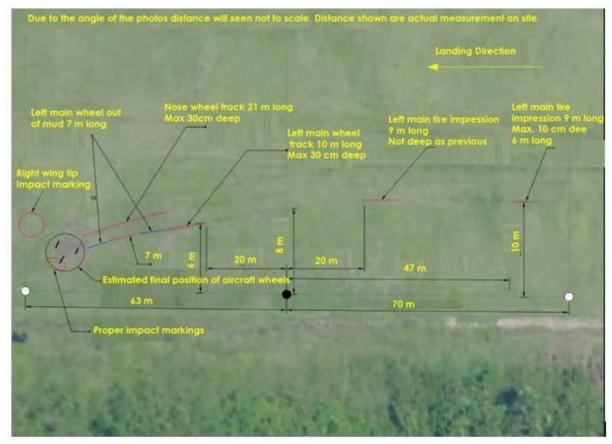


Figure 7: Overview of landing roll track-Mid length (Source MAF PNG)

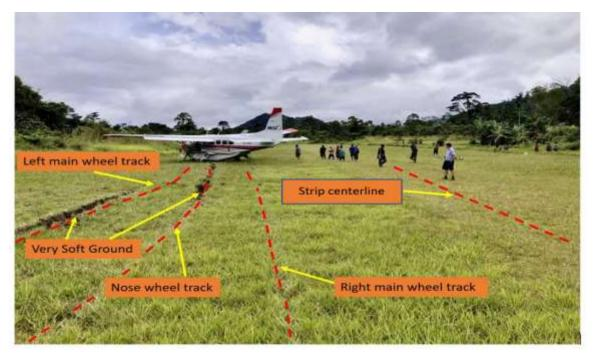


Figure 8: Tyre and impact markings on the runway

1.13 Medical and pathological information

No medical or pathological investigations were conducted as a result of this occurrence, nor were they required.

1.14 Fire

There was no evidence of pre- or post-impact fire.

1.15 Survival Aspects

After the aircraft came to its final resting position, the IP shut down the engine and exited the aircraft to open the main passenger door to allow the passengers to disembark.

According to the crew statements, after the passengers and crew had disembarked the aircraft, the IP turned on the aircraft battery power and sent a message to the Operator using the onboard V2 Track messaging system. The IP then sent a text message via phone to the Manager Flight Operations (MFO) requesting someone to come up on the Radio, which they did. The IP subsequently called the Operator on the aircraft's HF radio.

Air Traffic Services (ATS) advised AIC that there were no journal entries for P2-MAI as the Operator had advised ATS that the aircraft was unserviceable, but did not notify that the aircraft had experienced an accident.

1.16 Tests and research

There was no test and research conducted in this investigation.

1.17 Organisational and management information

1.17.1 Operator

Mission Aviation Fellowship is a trading name for MAF PNG Limited, which is a subsidiary of Mission Aviation Fellowship International. The Company Headquarters is in Mount Hagen.

MAF PNG Limited holds an Air Operator's Certificate (AOC) 119/003 issued under CAR 119 for commercial air operations in accordance with PNG CAR Part 125 and Part 135.

The Operator also holds a Maintenance Organisation Certificate (MOC) 145/003 and Part 141 Aviation Training Certificate 141/005.

1.17.2 Pilot Training and Checking Manual

The *MAF Pilot Training and Checking Manual* describes the six different phases (specific to SET type) of pilot *Flight Training Courses* under section 4.1. *Country, Area, Route and Aerodrome Training*. These phases in order of progression are as follows:

- 1. Operations Orientation
- 2. Right Hand Seat Area, Route and Aerodrome Familiarisation
- 3. Base Training
- 4. Line Oriented Flight Training
- 5. Supervised Experience
- 6. Restricted Solo Operations

According to the *MAF Pilot Training and Checking Manual*, the LOFT is part of the training programme carried out during normal operations and is designed to develop the pilot's competence and confidence in safely managing the aircraft, its passengers, and all associated operational requirements. This includes specific aspects central to the respective crew role assigned to the pilot. The PUI was undergoing phase 4 of the training at the time of the accident.

A secondary aim of the LOFT training is to begin area, route and aerodrome training. Emphasis is given to enhancing the pilot's non-technical skills and developing effective Threat and Error Management (TEM) practices.

According to the training records, the PUI's LOFT commenced on 11 February 2020 and he was on his fourth day, undergoing route and aerodrome training with the IP when the accident occurred.

1.17.3 Standard Operating Procedures (SOP)

1.17.1.1 Use of reverse thrust

According to *MAF SOP – C208*, Section 2.21.3 Short Field Landing, Note 1. (see Appendix C, 5.3) states:

Reverse thrust is permitted for all landings, but should be used only for airstrips where a minimum landing distance is required. Use of reverse thrust on wet or slippery runways may result in directional control difficulties. If reverse thrust is used, it should be deselected once ground speed reduces below 25 kt, to avoid engine FOD.

During the investigation it was established that the pilot used reverse thrust on landing for practice and familiarisation, in the context of training, although it was not required.

1.17.4 Operational Hazard Identification and Reporting System

According to the Operator's Operations Manual, Part C, MAF Airstrip charts are produced by an MAF owned software that uses a synchronised online database. The software is installed as an application on the electronic flight bags (EFB)¹¹ which are carried at all times while pilots are flying. Where an airstrip has changes to its conditions, the Flight Operations Manager (FOM) will make amendments to the database which will be immediately available to pilots when they synchronise the software on their EFBs. MAF Pilots are required to synchronise their EFB's before their first flight every day to ensure that they have the current MAF Airstrip Charts.

Temporary amendments to airstrip operations are made by Company Internal NOTAMs¹² and by PNG Air Services NOTAMs.

The Operations Manual, Part C, also states that all MAF pilots have the authority to submit NOTAMs to the FOM for inclusion in the internal NOTAM list. Internal NOTAMs are issued by the FOM to provide Company pilots with safety information not normally provided by regulatory authority NOTAMs.

According to the Operator, all of these reporting systems have been used in the past to raise awareness, but few pilots use them despite the systems becoming very simple and accessible.

The Operator further stated that after the accident, one of the company pilots had mentioned that he had experienced a bogging incident on the left side of the strip at Miyanmin during one of his flights in 2018. MAF did not have any records of the bogging event on record to indicate that it was reported.

1.18 Additional information

1.18.1 Ground roll distance

The Cessna 208 AFM Performance Chart for Landing Distance for Short Field with cargo pod installed was used to estimate the required landing roll of the aircraft at Miyanmin Airstrip during the accident flight (See Appendix E).

The chart notes that:

- Increase distances 10% for each 11 knots headwind. For operations with tailwinds up 10 knots, increase distances by 10% for each 2.5 knots.
- For operation on a dry, grass runway, increase distances by 40% of the ground roll figure.
- Use of maximum reverse thrust after touchdown reduces ground roll by approximately 10%.

¹¹ The EFB is provided to assist the pilot and crew with their operational duties it shall not be used as primary means of displaying flight data and is not designed as a certified navigational tool e.g. as a replacement for on board GPS systems. The EFB may be used to display maps and charts to aid and enhance situational awareness, to consult company or manufacturer documentation and to enable instrument approach procedures to be flown. ¹² A **notice to airmen** (**NOTAM**) is a notice filed with an aviation authority to alert aircraft pilots of potential hazards along a flight route or at a location that

¹² A notice to airmen (NOTAM) is a notice filed with an aviation authority to alert aircraft pilots of potential hazards along a flight route or at a location that could affect the safety of the flight.

Using the standard provisions of the chart, an estimated landing roll of 375.63 m was established. Miyanmin Airstrip has a length of 642 m.

1.18.2 Reverse Thrust

Thrust reversal, also called reverse thrust, is the temporary diversion of an aircraft engine's thrust so that it acts against the forward travel of the aircraft, providing deceleration. Propeller-driven aircraft generate reverse thrust by changing the angle of their controllable-pitch propellers so that the propellers direct their thrust forward. This reverse thrust feature becomes available with the development of controllable-pitch propellers, which change the angle of the propeller blades to make efficient use of engine power over a wide range of conditions. Reverse thrust is created when the propeller pitch angle is reduced from fine to negative. This is called the beta position.

When reverse thrust is applied, the propeller blade pitch angle moves from its normal forward position to the opposite side.

The beta range of operation consists of power lever positions from flight idle to maximum reverse. When the blade angle passes the maximum flat position, negative pitch is established which means reverse thrust is being applied.

Unlike fixed shaft or constant speed engines, when the split shaft PT6 engine power lever is moved aft, past the negative 5° propeller blade angle position, the pitch change starts to be accompanied by a progressive engine RPM increase. The maximum engine RPM 85% is reached when blade angle reaches around negative 11°.

For the C208 with the PT6 engine, the clockwise rotation of the engine and propeller would cause a counter-clockwise roll tendency of the aircraft.

1.19 Useful or effective investigation

The investigation was conducted in accordance with the *PNG Civil Aviation Act 2000 (As Amended)* and in accordance with the *Standards and Recommended Practices of Annex 13* to the *Convention on International Civil Aviation*.

2 ANALYSIS

2.1 General

The analysis of this report will discuss the relevant issues and circumstances resulting in the P2-MAI aircraft landing roll accident at Miyanmin Airstrip, Sandaun Province.

The investigation determined that there were no issues with the aircraft and all systems were generally operating normally. The analysis will therefore focus on the following issues but not necessarily under separate headings.

- Flight Operations
- Organisational

2.2 Flight operations

The investigation determined that the length of the Miyanmin airstrip was sufficient to cater for the aircraft's landing roll distance without the need to apply reverse thrust. However, the investigation found that the PUI was undergoing training and used reverse thrust for practice and familiarisation.

The PUI was also relatively new to the C208 aircraft. His inability to get the aircraft back onto centerline may have been due to a number of factors: PUI's limited experience level on the aircraft type, low proficiency level in the use of reverse thrust during landing rolls, soft strip surface and soil condition, misapplication of reverse thrust and ineffectiveness of the rudder.

On the ground, when RPM increased due to the application of engine power to use reverse thrust, the counter-clockwise tendency resulting from the torque generated due to the increase in engine/propeller energy, created load on the left mainwheel and equally unloaded on the right main wheel. This difference in frictional force created by the main wheels causes the aircraft to yaw left.

Considering the PUI statement, the action of applying rudder to counteract the effect of left yaw due to the torque effect of using reverse thrust and attempt to regain the centreline was not effective as the left main wheel was bogging intermittently during the landing roll in the soft ground. The investigation found the actions conducted by the PUI were not conducted in a timely manner to assist him in remaining on the centerline during the landing roll, and were ineffective to regain it when it was lost.

Nor the PUI or the IP were aware of the softened surface on the left of the strip. For this reason, no special briefing or anticipation to the potential effects of reverse thrust were considered by the flight crew, which explains why the IP did not take over control of the aircraft from the PUI when the aircraft deviated.

2.3 Organisational

2.3.1 Operational Hazard Identification and Reporting System

The flight crew did not identify any hazard related to the surface conditions of the airstrip, during the first landing of that day at Miyanmin, nor when the PUI flew overhead the strip, before the landing in which the accident occurred.

Furthermore, hazards associated to Miyanmin strip surface conditions were never identified and reported through the Operator's internal hazard reporting systems. Therefore, the airstrip chart used by the Operator for Miyanmin airstrip did not consider such conditions, which contributed to the lack of awareness of the crew in the context of the accident.

The Operator stated that only a few company pilots use the hazard/occurrence reporting systems to record identified hazards and occurrences. This indicates that the Safety Promotion activities that should be conducted in the context of the Safety Management System of the Operator were not effective enough to develop a strong safety reporting culture of the pilots.

3 CONCLUSIONS

3.1 Findings

3.1.1 Aircraft

- a) The aircraft had a valid Certificate of Airworthiness.
- b) The aircraft was certified as being airworthy when dispatched for the flight.
- c) The mass and the centre of gravity of the aircraft were not factors in this accident.
- d) There was no evidence of any defect or malfunction in the aircraft that could have contributed to the accident.

3.1.2 Crew

- a) The crew was licensed, qualified and medically fit for the flight in accordance with existing regulations.
- b) The crew were not aware of the Miyanmin Airstrip surface and soil conditions on the sides of the strip centerline.

3.1.3 Flight operations

- a) The flight was conducted in accordance with the MAF Operations Manual.
- b) Communication between the flight crew and relevant ATC units was on HF.
- c) During base to final approach the pilot encountered tailwind of 5-12 knots.
- d) The aircraft overshot the turn onto final approach,1.6 nm from the touchdown point at 900 ft AGL.
- e) The PUI applied reverse thrust on landing and aircraft veered left of the centerline due to the effect of torque.
- f) As the aircraft veered off, it entered into a softened area of the strip surface.
- g) The pilot applied right rudder in an attempt to counteract the effect of torque and regain the centerline, without achieving it.
- h) The aircraft got bogged in soft soil, causing the nose landing gear to collapse and the propellers and right wing to impact the ground.

3.1.4 Operator

- a) At the time of the accident, the Miyanmin airstrip did not conform with MAFI and AC 139-6 standards.
- b) The Operator had no record of hazards related to the surface conditions of Miyanmin airstrip, before the accident.

3.1.5 Rural Airstrip Agency (RAA)

a) The survey conducted by RAA and MAF PNG on Miyanmin Airstrip, identified a soft top layer (20 -30 cm) about 5 m outward from the centerline.

3.1.6 Flight recorders

- a) The aircraft was not equipped with a flight data recorder (FDR) or a cockpit voice recorder (CVR); neither was it required by regulation.
- b) The aircraft was fitted with a Garmin G1000 integrated avionics system and V2 Tracking system.

3.1.7 Medical

- a) There was no evidence that incapacitation or physiological factors affected the flight crew performance.
- b) There was no evidence that the pilot suffered any sudden illness or incapacity which might have affected his/her ability to control the aircraft.

3.1.8 Survivability

- a) The evacuation of passengers was conducted by the IP.
- b) The crew and passengers egressed the aircraft without injuries.
- c) The IP called the Operator to advise them of the accident.
- d) The Operator advised CASA PNG and AIC of the accident.

3.2 Causes [Contributing factors]

On landing, the PUI applied reverse thrust and the aircraft veered left of the centerline. Rudder was applied to get the aircraft back onto centreline, however, the rudder was not effective to counter the effect of reverse thrust as the left wheel entered in a softened area of the strip surface, which resulted in the aircraft being unable to regain the centerline as the landing roll progressed.

The PUI did not effectively manage the effect of torque to maintain centerline during the landing roll.

The PUI's limited experience level on the aircraft type, low proficiency level in the use of reverse thrust during landing rolls, soft strip surface and soil condition were contributing factors of the accident.

3.3 Other factors

The investigation found non-contributory safety deficiencies. These are addressed in the Factual and Safety recommendations.

4 RECOMMENDATIONS

4.1 Recommendations

As a result of the investigation into the accident involving a Cessna 208 Caravan aircraft registered P2-MAI at Miyanmin Airstrip, Sandaun Province, Papua New Guinea on the 14 February 2020, the PNG Accident Investigation Commission issued the following recommendations to address concerns identified in this report.

4.1.1 Recommendation number AIC 20-R28/20-1002 to MAF PNG Limited

Date issued: 29 September 2020

Pilot Safety Reporting culture

The PNG Accident Investigation Commission recommends that MAF PNG Limited, should review the Safety Promotion component of its Safety Management System, to ensure effective actions are taken to improve pilot's safety reporting culture.

Action requested

The AIC requests that MAF PNG Limited note recommendation AIC 20-R28/20-1002, and provide a response to the AIC within 90 days, but no later than 28 December 2020, and explain including evidence how MAF PNG has addressed the safety deficiency identified in the safety recommendation.

4.1.2 Recommendation number AIC 20-R29/20-1002 to MAF PNG Limited

Date issued: 29 September 2020

Reverse thrust.

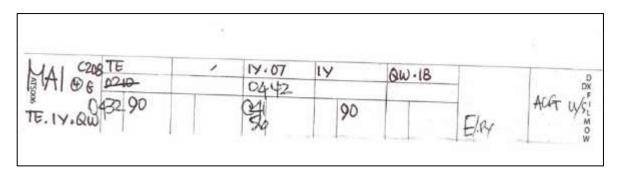
The PNG Accident Investigation Commission (AIC) recommends that MAF PNG Limited should ensure training programs include specific procedures for the use of reverse thrust, aligned with the framework of MAF SOP – C208, Section 2.21.3 Short Field Landing, Note 1.

Action requested

The AIC requests that MAF PNG Limited note recommendation AIC 20-R29/20-1002, and provide a response to the AIC within 90 days, but no later than 28 December 2020, and explain including evidence how MAF PNG has addressed the safety deficiency identified in the safety recommendation.

5 APPENDICES

5.1 Appendix A: FIS Flight Strip for the accident flight



5.2 Appendix B: RAA Miyanmin Survey Report

Airstrip name:	Miyanmin				
ICAO code:	AYIY		Date Surveyed:	10/6/2020	
Province:	West Sepik		Airstrip type:	🖾 one-way	
Take-off direction:	291	0520		two-way	
Co-ordinates (at parking bay):	S 04° 54.24	13'	Runway width:	10	m
	E 141° 37.3	392'	Runway strip width:	25	m
Elevation (at parking bay):	2597	ft	Runway length:	642	m
Elevation (at threshold):	2438	ft	Average overall slope:	7.8	%
			ion Surfaces (OLS)		
	the state of the second s	and the second se	e (both sides) (AC139-6)		
20% side slope, clear for 2m	above the run	way strip:	Yes 🗌 No/Non-servi	ceable ¹	
Additional Transitional side surface comments:					
Take-off/ Approach	Surface (AC13	9-6)	For two-way alrstr	ips only (AC13	9-6)
5% up from the horizontal, 5% side splay (left & right), clear for 600m horizontally:	Ves		5% up from the horizontal, 5% side splay (left & right), clear for 600m horizontally:	Yes No/Non-s	erviceable ¹
Additional 16	0m clearway		For two-way	airstrips only	
At same grade as airstrip, cle includes transitional side sur		🗆 Yes 🖾 No	At same grade as airstrip, clear for 160m,		Ves
160m from threshold, 5% up splay (L&R), clear for 600m:	, 5% side	Yes No	160m from threshold, 5% up, 5% side splay (L&R), clear for 600m:		Yes No
C	ritical obstacle	es (Take-off/A)	pproach Surface and Clearway)	
Description:	Distance to obstacle (m):	Angle (%) above horizontal:	Description:	Distance to obstacle (m):	Angle (%) above horizontal
Small leaf RHS	99	1.7		102.0	
Bushes fore	30	-1.7			
Tall banana tree	64	3.4			
Additional OLS or clearway comments:	Also a Buai p bush (63m a		1.7%), small banana tree (90m	n at -1.7%), and	l Large greer

SURFACE AND SUBSURFACE STRENGTH ASSESSMENT

Date of Testing:	10/6/20
Number of Tests Completed:	50 tests.
	27 tests in the regular spacing, and an additional 23 tests at two different areas
	associated with the P2-MAI accident.
Test Locations:	 24 tests along the centreline and in the runway strips. Tests in the
	runway strips were completed at 8m offset from the centre.
	 3 tests within the parking bay
	 9 tests within Area 1; on the left side of the airstrip between 370m
	and 390m, P2-MAI was on the left of centre at this location and left ruts.
	 14 tests within area 2; on the left side of the airstrip between 420m
	and 470m. This is where P2-MAI stopped.
	All the test locations and test results are shown on Figures 1 and 2.
ioil Type:	Fine-grained soils overlying gravel
Surface Strength comment:	The surface 100mm generally comprises fine-grained soil with good grass
	cover.
	in areas it is soft as evidenced by the presence of ruts from aircraft wheels, and
	in general it got softer further from the centreline. There were ruts up to
	150mm deep in the centre between S80m and 600m, and more ruts at the P2-
	MAI accident site on the left side; these have been backfilled with gravel since.
	At the time of the survey the surface strength was assessed as medium with
	soft patches.
Subsurface Comment:	All test locations reached refusal before the 1.2m test depth, likely on the
	underlying gravel Out of the 50 tests the minimum refusal depth was 0.2m
	(10 test results); the maximum 0.9m [1 test result]; and the median refusal depth 0.45m.
	23 out of 27 test results of the tests completed in the regular spacing at 60m
	intervals and in the parking bay were adequate. 3 test results (at locations Om
	right side, 540m left side, and one in the parking bay) were weak, and 1 test
	location (420m left side) was inadequate. All tests within the centre are
	adequate.
	The test results within Area 1 are generally adequate, however, the line
	furthest from the centre line have two tests weak test results (T3 and T6) and
	one test inadequate (T9). All tests refused with 0.8m depth, and typically
	before 0.4m,

5.3 Appendix C: MAF PNG Miyanmin Airstrip Survey Report

MAF PNG Airstrip Survey Report Form (ver 1.11 200525)

Survey Report / Field Sheet (Page 1)

	1
A.A.A	
MA	~
	_

Airstrip Name:	Miyann	nin		Season www	/Draici	Dry	Area QNH (mb):	1011
Airstrip ID:	AYIY	t	. 8	Date Last S	iurveyed:	09 Mar 201	1 Organisation:	MAF
Province:	West Se	pik		Date of this Survey:		10 Jun 202	Organisation:	MAF
Airstrip Type One way/Two way	One w	One way Surveyed By None: Andy Symmetry		Andy Symmonds				
Airstrip Coordinates	Latits	ide (S) Use Decre	io/ Mits	Longit	ude (E) Use Dec	initial Mint	Elevation G	P\$:
Anstrip Coordinates	Degrees	Minutes	(Dec Deg)	Degrees	Minutes	(Dec Deg)	Feet	
Coordinates sewest elevations	04	54.0960	04.901600	141	37.0840	ABUARKER	2438	
Coordinates regnest Elevation:	04	54.2450	04.904083	141	37.3970	REDAUGER	2602	
Coordinates Parking Say:	04	54.2430	04.904050	141	37.3920	AB0350324	2597	
Takeoff RWY Bearing GPS		291		Takeoff RW	Y Heading An	craft competiti		
Landing threshold Lowest Elevation		11		Parking Bas	Elevation (ft	Aircraft Altimeter:		

l.	Calculated /	lirstrip information	
Calculated Length (m) from GPS Latitiongs	642	Measured Length (m) non-tour distances	647
Calculated Slope (%) from SPI attraster	7.8	Measured Slope (%) from later distances:	5.8

Calculated Airstrip Information					
Calculated Length (m) from GPS cat/Long	642	Measured Length (m) from lower distances:	647		
Calculated Slope (%) from GPS obtitudes:	7.8	Measured Slope (%) from lossy distances:	5.8		

Average RWY Width (m) consistent	10	Minimum RWY Width (m) Messarest	10
Average RWY Strip Width (m) consistent:	33	Minimum RWY Strip Width (m) Measured	- 25
Average Fly Over Area Width (m) colulated:	61	Minimum Fly Over Area Width (m) Measured:	51
Average Transverse Slope (%) colculated:	3.6	Maximum Transverse Slope (%) calculated	2.6
Comments on Runway Surface Compare to standard:		STATE STATES	
Comments on Runway Surface Compare to standard: Mostly firm, some soft areas		940 (DA155A	
	nderat:		
Mostly firm, some soft areas	A DATE OF THE OWNER		

RAA Requirement: Does the Transitional Side Surface meet the standard? Austrip edges at 20% stope clear for 10m

Yes

RAA Obstacle Free Gradie	111 5% for 600m	from RW	r threshold	
Is it free of obstacles?		211	Ye	5
MAF Clearway 160m at some	slope os oirstrig			
Is it free of obstacles?			No	¥.
MAF Obstacle Free Gradie	ent 5% for 600n	1 from end	of clearway	
Is it free of obstacles?		.0	No	8
Indicate Critical Obstacles	Distance (m) &	Inclination	(deg) from The	esholat
Obstacle 1 Small leaf RHS	Distance	99	inclination:	1.0
Obstacle 2 Bushes fore	Distance	30	Inclination:	-1.0
Obstacle 3 Buai Palm	Distance	130	Inclination:	1.0
Obstacle 4 Small banana	Distance	90	Inclination	-1.0
Obstacle 5 Tall banana	Distance	64	Inclination;	2.0
Obstacle 6 L green bush	Distance	63	inclination:	-1.0
Reduction to Effective Air	strin Longth	Imlosh	distant	151

	RWY threshold
s?	
ot same slope as oirstrip	
s?	
Gradient 5% for 600m from	n end of clearway
s?	
tacles outonce (m) & inclin	ation (deg) from Threshold
Distance	inclination
Distance	inclination:
Distance	inclination
	s? Gradient 5% for 600m from s? tacles Outonce (m) & inclu Distance Distance Distance Distance Distance

MAF PNG Airstrip Survey Report Form

(ver 1.11 200525)



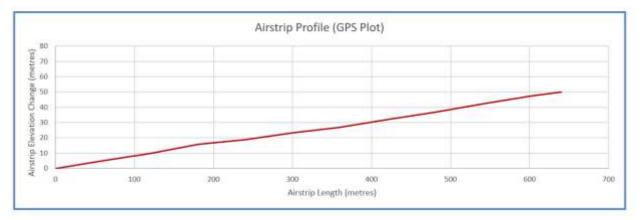
Survey Report / Field Sheet (Page 2)

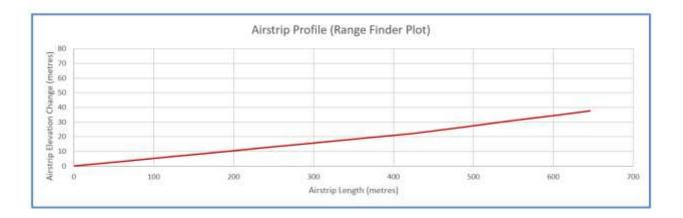
Surface Cover:	Short grass	Soil Type:	Fine grain soil (silt, clay)		
Surface Hardness:	Medium	Soil Moisture:	Saturated / Non-serviceable		
Surface Roughness:	Smooth	Drains:	Good		
Windsock Present?	Yes	Marker Cones Present?	Yes		
Windsock Setout:	Complying	More Cones Required?	Yes		
Windsock Condition:	Adequate	Number Required:	1		

Main Airstrip Survey Measurements													
Station	Airstrip Mea	surements GPS	Airstrip Measurements Range Finder		Widths (m) Approximate			Width/Camber (to drains/cone markers)					
	Elevation (ft)	Total Distance (m)	Distance (m)	74	Runway			Left	Left	Right	Right		
1	2438	0	0	0.0	10	26	64	13	0.0	13	0.0		
2	2454	60	62	-3.0	10	-34	88	16	-1.0	18	-1.0		
3	2470	120	59	-3.0	10	35	55	18	-1.0	17	0.0		
4	2490	181	62	-3.0	10	-35	58	17	-2.0	18	0.0		
5	2500	240	58	-3.0	10	36	51	18	0.0	18	0.0		
6	2514	300	62	-3.0	10	25	53	18	-2.0	17	0.0		
7	2526	360	60	-3.0	10	-34	53	17	-2,0	17	0.0		
8	2543	420	61	-3.0	10	35	56	17	0.0	18	0.0		
9	2559	480	60	-4.0	10	- 35	64	17	-2.0	18	1.0		
10	2576	540	61	-4.0	10	-36	57	17	-2.0	19	1,0		
11	2593	600	62	-4.0	10	34	64	17	-1.0	17	0:0		
12	2602	640	40	-4.0	10	35	67	18	-2.0	17	1.0		
13	100000							and the second					

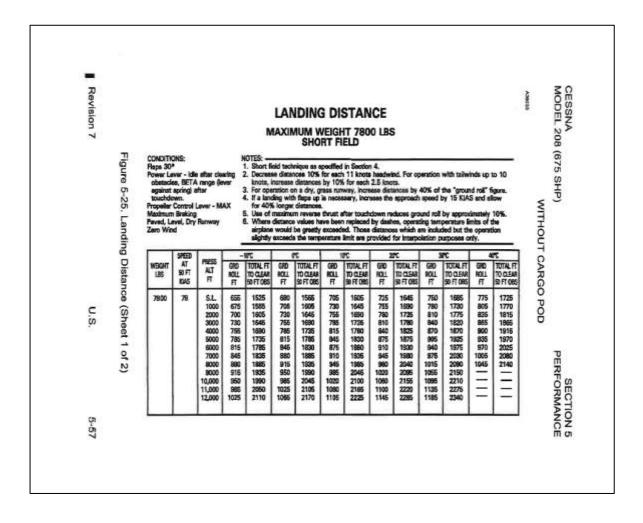
MAF PNG Airstrip Survey Report Form (ver 1.11 200525)







5.4 Appendix D: Cessna 208 AFM Performance Chart for Landing Distance for Short Field with cargo pod installed



MAF Internal NOTAMs

	1500-010		appropriate penalties due to the surface	1.000				13548.00
KANAINJ	AYKJ	closed	Long Grass	BSV	19- 085	15/02/20	23/12/19	AYGA
KAR KAR	AYKR	closed	Grass growing through Tar surface. Very long E grass on edges of centerline. Drainage ditches not cleared and significant holes and ruts in Tar sections.		19- 016	15/02/20	30/04/19	AYMD
KOMBAKU	AYOU	caution	Unreliable airstrip reports and poor airstrip conditions, operations only permitted with FOM approval	BSV	19- 001	15/02/20	31/03/19	AYMD
KOPIAGO	AYKG	caution	Closed to all flights to and from AYTB due to aggressive behavior in TB and lack of crowd control at AYKG. FOM approval required for flights from all other locations.	BSV	18- 079	15/02/20	31/01/19	AYGA
KORA	AYOZ	closed	Rea visited 10/10/19, Found substantial pig damage, windsock U/S and length 45m shorter than surveyed length	TWN	19- 091	15/02/20	09/01/20	AYGA
KOROBAKA	KBA	closed	Very long grass and bushes on runway. Landslide also infringing into the runway about half way down	BSV	19- 086	15/02/20	23/12/19	AYGA
LABALAMA	LBA	caution	Airstrip can be very boggy when wet. No operations if any rain in the last 24 hrs	BSV	19- 073	15/02/20	14/10/19	AYGA
MAGLERI	AYMG	closed	Closed by community, no windsock or cone markers	BSV	19- 103	15/02/20	11/03/20	AYGA
MAIMAFU	AYMF	caution	Parking Bay under construction. Park at top. Parking bay needs accessment before use.	PJW	19- 092	15/02/20	16/01/20	AYWK
MAMUSI	AYMX	closed	Long Grass and no windsock	BSV	19- 082	15/02/20	05/12/19	AYGA
MANU	MNU	closed	Long grass	TWN	20- 012	15/02/20	05/05/20	AYGA
MAPODO	AYPO	closed	Small shrubs on runway, long grass, generally poor condition	LAN	20- 009	15/02/20	21/04/20	AYMH
MEGAU	MGA	closed	Long Grass, windsock in poor condition	BSV	20- 006	15/02/20	16/04/20	AYGA
MENDI	AYMN	closed	Closed in CASA NOTAMs	BSV	18- 84	15/02/20	30/04/19	AYGA
MENGAMANAU	MEG	closed	Long Grass and generally poor condition	BSV	20- 008	15/02/20	16/04/20	AYGA
MENGINO	AYEG	closed	Long grass, clearway issues and generally poor maintenance.	BSV	20- 010	15/02/20	30/04/20	AYGA
MIYANMIN	AYIY	closed	Aircraft grounded due to maintenance and currently on threshold until able to be moved	BSV	20- 015	15/02/20	15/05/20	AYGA
MOUNT HAGEN	AYMH	caution	Two tail trees infringe on the approach to RW26, Pliots to exercise caution, especially in poor weather	BSV	19- 100	15/02/20	24/02/20	AYGA
MULUMA	AYMU	caution	Work on surface in progress within 80m of	MMB	20-	15/02/20	05/05/20	AYTE



5.6 MAF PNG Airstrip diagram for Miyanmin showing airstrip still closed.